

April 6 - 8

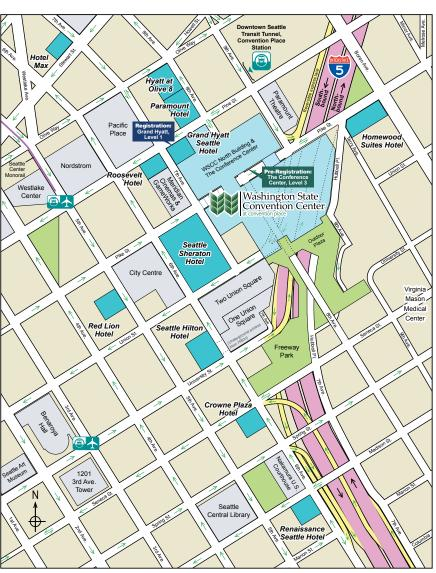
Washington State Convention Center 800 Convention Place, Seattle, WA 98101

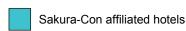
Convention Site Map and Floor Plans

Revised March 15

Area Map, Downtown Seattle

Note offsite locations for Registration and Pre-Registration







The Downtown Seattle Transit Tunnel is the first tunnel of its kind in the United States to be used by both buses and light rail simultaneously.

Tunnel hours of operation:

Monday - Saturday: 5:00 am - 1:00 am 6:00 am - Midnight Sunday:

Sound Transit Light Rail to/from Sea-Tac Airport:

Fare: \$2.50 for adults, \$2.00 for ages 6-18, free for 5 and under. Travel time: approx. 37 min.

The last stop for light rail is the Westlake station: light rail trains do not stop at Convention Place. See www.soundtransit.org for complete details.

Metro Bus Ride-Free Area:

All buses (but not light rail) are free to ride from 6:00 am - 7:00 pm daily between any of the stations on the tunnel:

- Convention Place
- Westlake
- University Street
- Pioneer Square
- · International District/Chinatown

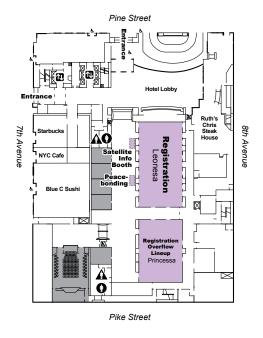
See metro.kingcounty.gov for complete details.

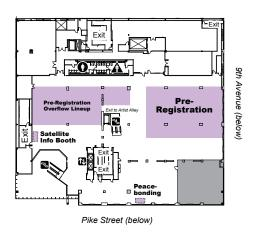
- One-way street
- Two-way traffic begins/ends



Registration: Grand Hyatt, Level 1

Pre-Registration: The Conference Center, Level 3



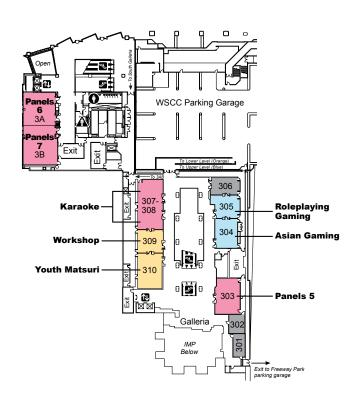




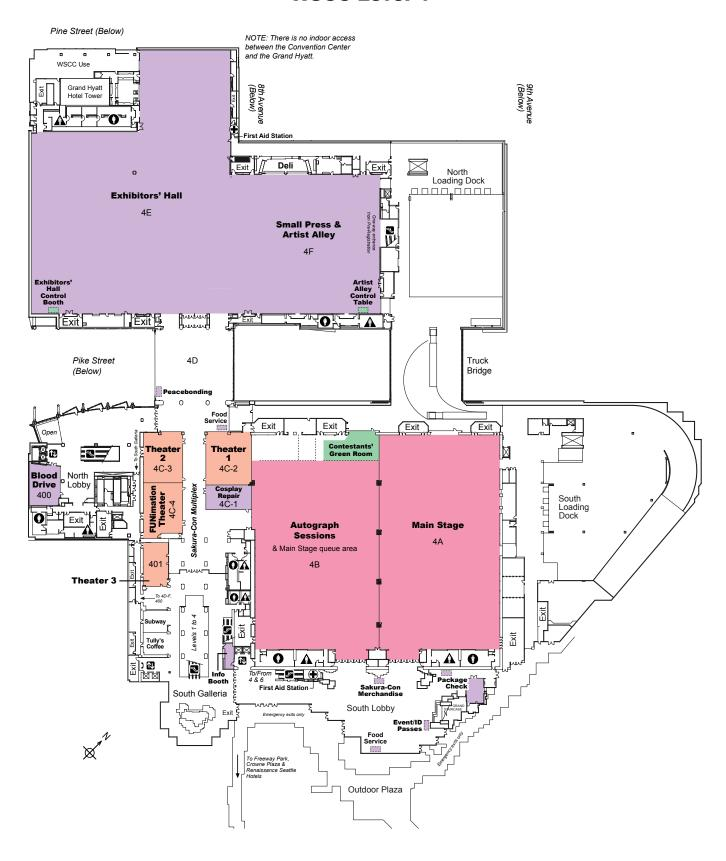
WSCC Level 2

0 Ĭ Panels 8 205 **Manga Library** 204 **Charity Auction** Preview & Art Show Kimono Workshop 212 203 **Photo Booth** 8 **Convention Office** Press & Industry Office 213 202 Exit Reception Lost & Found Prize Store 214 201

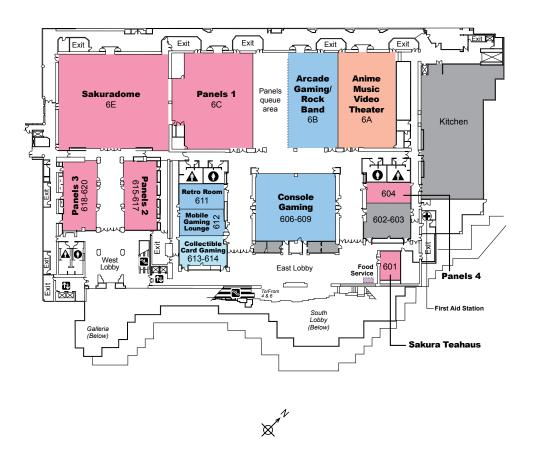
WSCC Level 3



WSCC Level 4



WSCC Level 6



Legend

- Event and Panel Rooms
- Video Theaters
- Merchandise and Services
- Workshops, Arts and Crafts
- Video Gaming
- Tabletop Gaming
- Sakura-Con offices
- Rooms not accessible by attendees

- ▲ Men's restrooms
- Women's restrooms
- Escalators to level above/below
- Elevators accessible by attendees
-) Pay phones
- First Aid Stations (Levels 4 & 6)